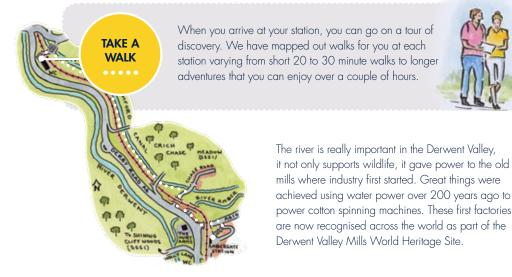


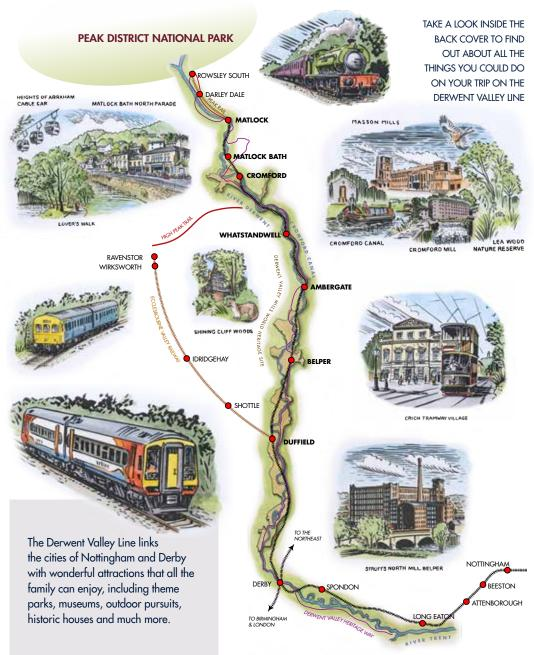
YOUR ADVENTURE STARTS HERE



Jump aboard the Derwent Valley Line and see what you can spot on your journey - you will have a great view out from your train window. Can you count how many stations you will call at or how many times you cross the River Derwent?

Whether you like discovering history, spotting wildlife, or just enjoying the trains, get out in the fresh air and explore the Derwent Valley Line. You can also have fun in the parks and playgrounds which are found on many of the walks.





CASTLE

DUFFIELD

THE STATION GARDENS

The Station platform gardens are in a Mediterranean style, with lots of herbs and colourful insect friendly plants. This joint project involved a number of groups including the railway companies and the local community.



DUFFIELD CASTLE

LESBOURNE LEY RALWAY The footprint of one of England's largest castles points to the importance of this area in Norman times. A rebellion by Robert de Ferrers (Earl of Derby) against King Henry II led to the destruction of Duffield Castle in 1173,

> almost 100 years after its construction. Climb the steps and follow the verse to help you imagine the dramas that took place here.





TAKE A WALK

10 minutes from the station is Duffield Millennium Meadow Return via Town Street to enjoy the local shops. You can extend your walk with a visit to Duffield Castle and enjoy views across the Derwent Valley. 10 mins from the Station (steps involved)

....



ECCLESBOURNE VALLEY RAILWAY

Ecclesbourne Valley Railway meets the main line at Duffield. This heritage railway runs steam trains and classic diesel railcars between here and Wirksworth and from Wirksworth to Ravenstor.

See posters and look online for details.



DUFFIELD MILLENNIUM MEADOW

Duffield Millennium Meadow sits at the confluence of the Derwent and its tributary the Ecclesbourne. This nature reserve was created by local residents to enhance the wildlife and beauty of the site. There are at least 3 different habitats that each support a variety of wildlife.



Marsh Cranesbill flowers here in spring & summer Photo by: Kieron Houston



At Duffield Millennium Meadow look out for the seed pods resembling birds beaks. Photo by: Kieron Houston

COUPLE OF THINGS TO KEEP YOU ACTIVE IN DUFFIELD

EXPEDITION TIME

Go and see if you can find the spot where the Ecclesbourne meets the River Derwent

Visit Duffield Castle and try to find the Well



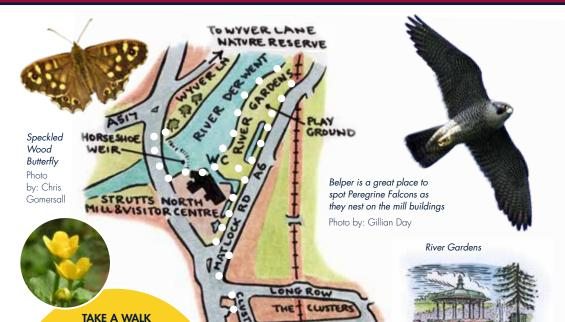
What is a confluence and what is a tributaru?

What are the 3 different habitats created in the nature reserve?

Name an animal and plant for each of these habitats. (CLUE: Read the panels on-site)

DUFFIELD BELPER AMBERGATE WHATSTANDWELL **CROMFORD MATLOCK BATH MATLOCK** 05

BELPER



For a walk to Strutt's Mill and the River Gardens, take the steps from Platform 1 along the path through 'The Clusters' (10 mins) and return to the station via the vibrant town centre (10 mins). To visit the Market Place, Memorial Gardens and Belper Parks, leave the station via the ramps to the over bridge and alley to the town centre

BELPER PARKS

Belper Parks Local Nature Reserve is a short walk from the station, it's a great place for a stroll or a picnic. There are ancient flower rich grassland, woodland and a brook providing habitats for a wide range of plants and animals. The main paths are well surfaced and the fitness trail and playground at the top have fine views over Belper and the Derwent Valley.

STRUTT'S MILL AND RIVER GARDENS

The imposing Mill complex and Museum in Belper is a gateway to understanding cotton spinning in the Derwent Valley and the industrial revolution as a whole.

A walk around Belper highlights the impact of the Strutt family who in the late 1700's and early 1800's built the mill buildings, rows of millworkers' cottages (The Clusters) and harnessed the waters of the River Derwent to power the mill wheels. The impressive River Gardens feature a children's play area, riverside promenade, ponds and rock gardens, also created by the Strutt family.



Market Place Photo by: Emma Moore



Strutt's Mill from over the bridge Photo by: Ashley Franklin

HOW MANY MILLS?

There is a North Mill and an East Mill in Belper. Can you guess which is which?

The original Mill built by Jedediah Strutt in 1786 had a wooden frame and burnt down

Do you know how the later mills were built?

(This is the method that was later used to build skyscrapers!)





Get your ducks in a row!!

There are lots of ducks in the River Gardens. Can you spot any of these?



Mallard Tufted

2

Pochard



DUFFIELD BELPER

AMBERGATE

START

KING STREET

WHATSTANDWELL

HARKET

BELPER PARKS

CAL NATURE RESERVE

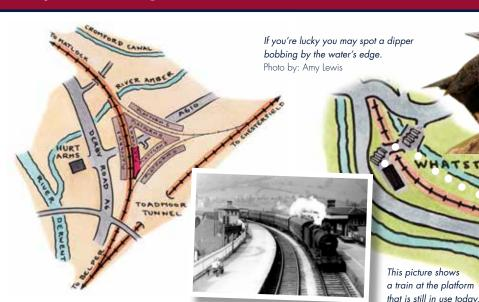
PARKING

CROMFORD

MATLOCK BATH

MATLOCK

AMBERGATE



TOLLHOUSE

Ambergate has an interesting transport history with canal, road and railway. The canal was built first in 1794, followed by the road in 1817 and the railway was squeezed between them in 1849. Ambergate gained its name from the tollgate near the crossing of the River Amber. This comprised 3 sets of gates and the Tollhouse building near to the The Hurt Arms.

Betty Kenny Tree

(Shining Cliff Woods)



OLD STATION

By 1876, Ambergate had a triangular station layout with six platforms and trains to Manchester, Leeds and London (see above). The current platform is located where Platform 2 is shown h ahlighted in red. As you leave the station down the steps can you see where platforms 3 and 4 once stood? When you return on the train from Whatstandwell, the eagle-eyed may also see where the railway ran towards Platforms 5 and 6. See if you can find remains of the old station.



TAKE A WALK

Ambergate is a good starting point for a walk along the Cromford Canal where you can re-join the train at Whatstandwell. This two mile stretch of the canal is a nature reserve and the woods and meadows are Sites of Special Scientific Interest (SSSI).

....



This is a great area for bird watching. Take a small notebook and make simple sketches and notes for identification or look them up on your smartphone. Not surprisingly, I like all birds (but some taste better than others!)





BECOME A TREE DETECTIVE

You can probably guess these 2 trees but can your detective skills enable you to identifu any other trees? You may need a field guide to help (or maybe you are with a smart Alec!)

EXTEND YOUR WALK

The more adventurous may take a longer walk to discover the ancient woodland of Shining Cliff Woods, where in spring there is a fine display of Bluebells. You could also hunt in the woods for the remains of an ancient Yew known as the "Betty Kenny" tree is said to be the origin of the lullaby "Rock-a Bye Baby".

An Ordnance Survey map is recommended for finding your way to Shining Cliff Woods and take extra care as there is no footway along Holly Lane leading to the woods.

WHATSTANDWELL



CROMFORD

TO SHINING CLIFF WOODS

(5551)

AMBERGATE

WHATSTANDWELL



There's one at the end of this walk.
See if you can find where it is hidden.

Here's a clue: It's really big!



CRICH TRAMWAY VILLAGE

Whatstandwell is the nearest station for a visit to Crich Tramway Village. It's an uphill walk (just over a mile) or you could get a bus from Ambergate or Matlock Bath or a taxi. There's loads to see and do, so give yourselves plenty of time.

GREGORY

TUNNEL

TO LEA WOOD LNR

VENT RIVER

(STEEP PATH)



Keep an eye out for insects along the canal, you can see Pond Skaters and Hawker dragonflies Dragonfly by: Vicky Nall/ Skater: Shutterstock





AQUEDUCT

COTTAGE

You Hou!

TAKE A WALK

Cross the railway footbridge, halfway up the stone steps, join the canal towpath and turn left towards Cromford. It's about 2 miles to High Peak Junction.

Return by the same route or continue for a further mile to Cromford Station to get the train.

....



CRICH STAND

On the first part of the walk you might spot what looks like a lighthouse on the hills to your right. This is "Crich Stand" and is a memorial to the 11, 409 soldiers from the Sherwood Forest Regiment killed in WW1.

Whatstandwell can boast of 2 famous and heroic women:

Florence Nightingale had a huge impact on the modern nursing profession.

She spent her early childhood and many summers at Lea Hurst (a house up on the hill) and returned here in 1856 after nursing soldiers during the Crimean War.

Ellen MacArthur is a world famous solo, long distance yachtswoman, who at 28 years of age became the fastest person to sail around the world.

Ellen MacArthur and her pet dog "Norman"

Photo by: Joss Bleriot/Ellen MacArthur Foundation®

Florence Nightingale Photo from Derbyshire Record Office



Your voice carries much further in a tunnel. Why do you think that is?

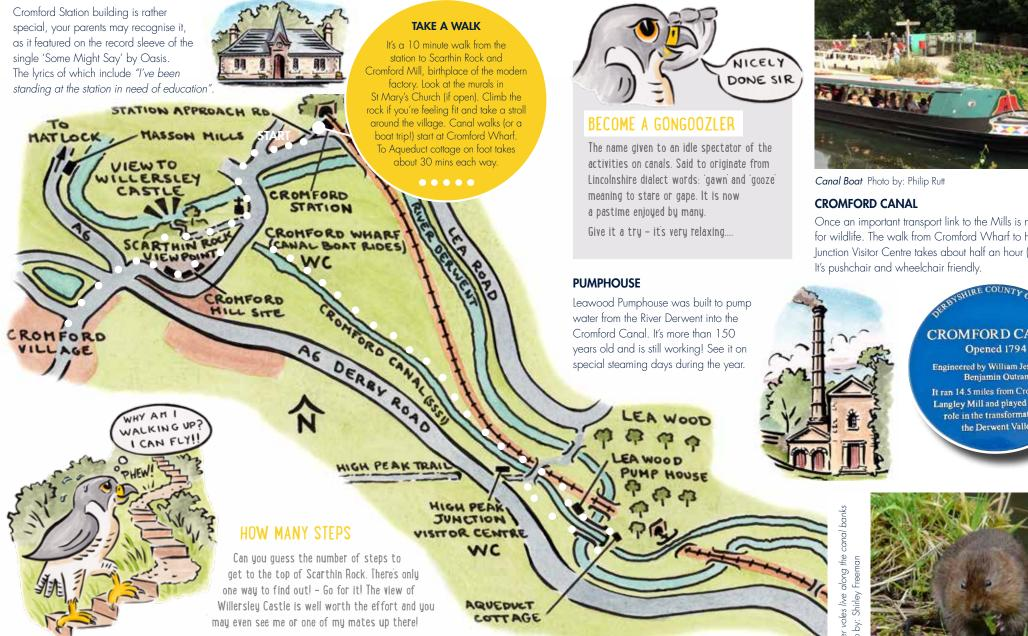
When you get to The Gregory
Tunnel, see if you can hold a
conversation with someone
standing at the other end You won't need to shout.

DUFFIELD BELPER AMBERGATE WHATSTANDWELL

CROMFORD MATLOCK BATH

MATLOCK

CROMFORD



Once an important transport link to the Mills is now a haven for wildlife. The walk from Cromford Wharf to High Peak Junction Visitor Centre takes about half an hour (1.5 miles).

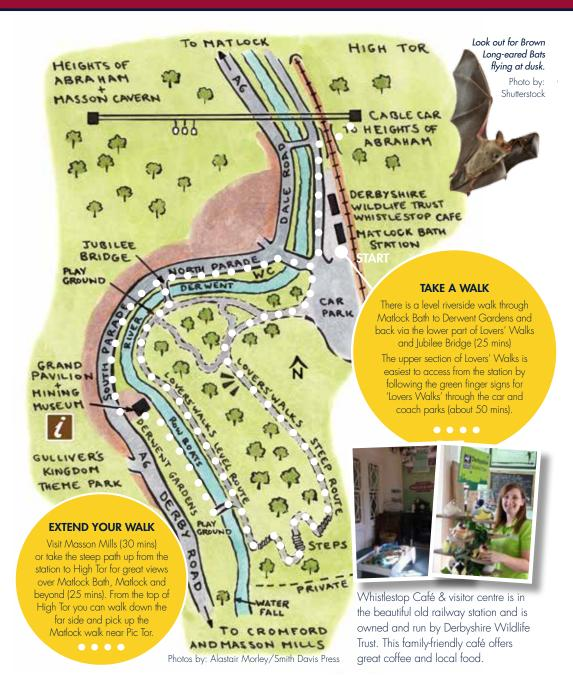


Engineered by William Jessop and Benjamin Outram It ran 14.5 miles from Cromford to Langley Mill and played a pivotal role in the transformation of the Derwent Valley



MATLOCK

MATLOCK BATH



ONE OF THE COUNTRY'S FIRST TOURIST DESTINATIONS

Matlock Bath is one of the country's first tourist destinations and has been popular since the late 17th Century when the spa waters were discovered. It's heyday was in Victorian times when it became known as "Little Switzerland".

Since 1787, The Heights of Abraham has attracted visitors to the impressive caverns and scenic pleasure grounds. In 1984, Britain's first alpine style cable car was opened providing today's spectacular journey across the Matlock garge.

GREEN MAN TRAIL

As you walk along Lovers' Walks and through Derwent Gardens look out for twelve sculptures hidden on trees which form the new Green Man Trail. The Green Man is a pagan nature spirit and a symbol of rebirth and the growth cycle renewing each Spring, bringing a plentiful harvest. Decorated with leaves, the Green Man is often found carved into sculptures and buildings. Pick up a trail and quiz sheet from local outlets in Matlock Bath.



MASSON MILLS

Masson Mills, built in 1783 and part of the Derwent Valley Mills World Heritage Site, is the finest surviving and best preserved of the Arkwright cotton spinning mills. You can experience sights, smells and sounds of the historic machinery. There is also a shopping village and restaurant.



BIRD'S EYE VIEW

I get great views flying over Matlock Bath but you can take the cable car or climb up to the viewpoint on Lover's Walk. While you're there, see if you can spot these 4 things and fill in the gaps:

1)	Kingdom.	3)	Cable
2) The Grand	d	4)	Jubilee

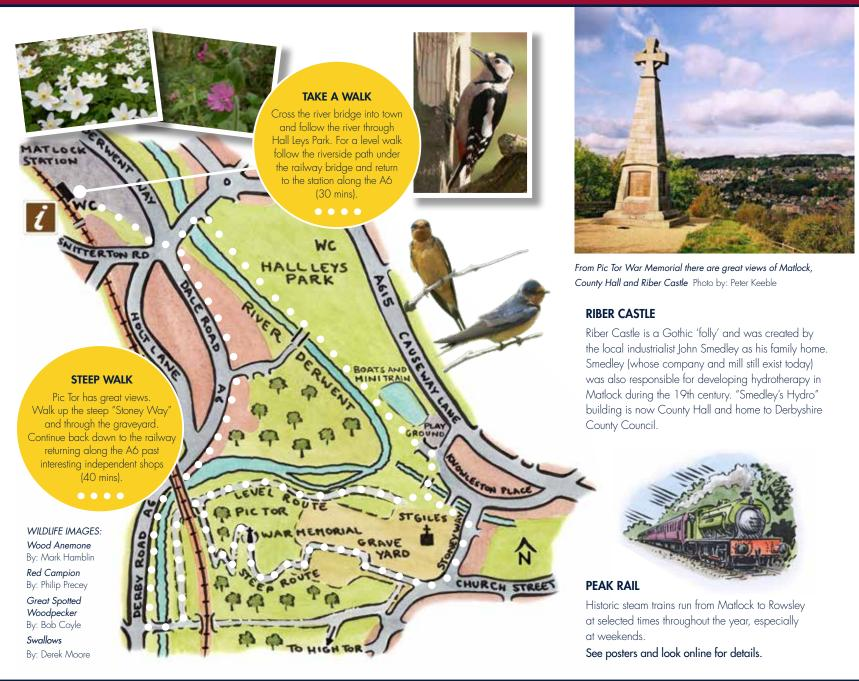


THE GRAND PAVILION

The Grand Pavilion is one of many fine buildings in the town relating to its time as a spa. It now houses the Peak District Mining Museum where there is also Tourist Information available.

DUFFIELD BELPER AMBERGATE WHATSTANDWELL CROMFORD MATLOCK BATH MATLOCK 15

MATLOCK



SPOT THE DIFFERENCE

Can you find this building?

It was the old tram stop for a rather special cable operated tram that's now long gone.







POOH STICKS FRIENDLY

Yes, you know how to play it. The bridges in and around Hall Leys Park are just the place.





Riber Castle

Photo by: Alastair Morley

MATLOCK DUFFIELD BELPER AMBERGATE WHATSTANDWELL CROMFORD MATLOCK BATH 17

PLACES TO VISIT

Places to Visit in the Derwent Valley

We are sure you will want to return another day to explore more places on the Derwent Valley Line. There are many fun places to visit on a day out along the route between Derby and Matlock. From Matlock there are bus services into the Peak District National Park. You can also catch the Derwent Valley Line trains to explore the places along the Trent Valley between Derby and Nottingham.





Chatsworth (bus link from Matlock)
chatsworth.org
Haddon Hall (bus link from Matlock)
haddonhall.co.uk

MATLOCK

Peak Rail (5) peakrail.co.uk

MATLOCK BATH

Heights of Abraham (5) heightsofabraham.com

Whistlestop Cafe (1) derbyshirewildlifetrust.org.uk

Peak District Mining Experience (10) peakdistrictleadminingmuseum.co.uk

Gullivers Kingdom (15) aulliversfun.co.uk

MATLOCK BATH/CROMFORD

Sir Richard Arkwright's Masson Mills Working Textile Museum (20) massonmills co.uk

CROMFORD

Cromford Mill and Village (10) cromfordmills.org.uk

Cromford Canal Narrowboat Cruises (10) birdswood.ora

WHATSTANDWELL

Crich Tramway Village (30) or bus link from Ambergate or Matlock Bath tramway.co.uk

BELPER

Strutt's North Mill (10) belpernorthmill.org.uk

DUFFIELD

Ecclesbourne Valley Railway (5) e-v-r.com

DERBY

Derby Quad (20 or bus link) derbyquad.co.uk

Derby Museum & Art Gallery (20 or bus link) derbymuseums.org

MA

Pickford's House Museum (20 or bus link)

derbymuseums.org

ATTENBOROUGH

Attenborough Nature Centre (10) attenboroughnaturecentre.co.uk

NOTTINGHAM

cityofcaves.com

Galleries of Justice (10)
galleriesofjustice.org.uk
Nottingham Castle (15)
nottinghamcity.gov.uk/castle
Brewhouse Yard Museum (10)
nottinghamcity.gov.uk/castle
Nottingham Contemporary (10)
nottinghamcontemporary.org
City of Caves (10)



ROWSLEY SOUTH DARLEY DALE MATLOCK BATH CROMFORD WHATSTANDWELL RAVENSTOR WIRKSWORTH AMBERGATE IDRIDGEHAY BELPER SHOTTLE DUFFIELD

PLAYGROUNDS

Along several of the walks there are playgrounds shown on the maps including at Belper River Gardens, Belper Parks, Lovers' Walks and Derwent Gardens in Matlock Bath, and Hall Leys Park in Matlock. There are also extensive play areas at several visitor attractions including at Crich Tramway Village, Gulliver's Kingdom and The Heights of Abraham.

Derwent Valley Line Travel Information

Trains on the Derwent Valley Line operate a frequent service between Nottingham, Beeston, Attenborough, Long Eaton, Derby and the local Derwent Valley Line Stations.

The journey from Derby to Matlock takes around 30 minutes, and from Nottingham about an hour. From Matlock bus services run to the Peak District National Park.

FOR MORE INFORMATION PLEASE VISIT:

National Rail Enquiries – 03457 48 49 50 or www.nationalrail.co.uk Traveline 0871 200 22 33

www.derbysbus.info

WALKING TIME FROM THE NEAREST STATION

Most attractions listed are within a 20 minute walk of their nearest station, with many even closer. The walking time is indicated in brackets after each attraction name e.g. (10) = 10 minute walk.

Twelve Station to Station Walks between 2 and 8 miles offer scenic hillside, riverside and woodland walks between

DERBY

TO BIRMINGHAM

derbyshire.gov.uk/ derwentvalleymills

stations. Leaflets available at

DERWENT VALLEY STATION

TO STATION WALKS

DERBY CATHEDRAL PEREGRINE PROJECT



The character of Perri the Peregrine is based on the Peregrine Falcons that nest at Derby Cathedral and on Belper Mill.

The peregrines at Derby Cathedral have become very famous due to the webcams situated at the Cathedral. These give everybody, access to the birds around the clock, without disturbing them! On the 'Nest cam' you can often see the courtship and nesting activities, whilst on the 'Tower cam' you can watch them roosting, resting and feeding.

Throughout the summer you can visit the peregrines yourself with one of Derbyshire Wildlife Trust's watch point events which are set up on Derby Cathedral Green. This is normally when the chicks have hatched, so hopefully you'll get a good chance at spotting one. For more information visit

www.derbyshirewildlifetrust.org.uk/derby-cathedral-peregrine-project

FOR MORE INFORMATION PLEASE VISIT:

www.derbyshirewildlifetrust.org.uk
www.derwentvalleymills.org
www.scenicrailbritain.com/derwentvalleyline

This booklet has been produced with the support of the following organisations:













